10.544.00

Prepared by and return to:
William M. Seider, Esquire/ca
Williams, Parker, Harrison, Dietz & Getzen
200 South Orange Avenue
Sarasota, Florida 34236
(941) 366-4800

DECORDED IN DEFICIAL RECORDS
INCTRUMENT # 2000004002 5 DCC
INSTRUMENT # 2007024702 5 DCC
INSTRUMENT # 2007024702 5 DCC
2009 MAR 02 04:00 PM
KAREN E. RUSHING
CLERK OF THE CIRCUIT COURT
SARASOTA COUNTY,FLORIDA
CBETHEL Receipt#1139582



CORRECTIVE FIFTH AMENDMENT TO DECLARATION OF CONDOMINIUM

KENSINGTON PRESERVE OF ST. ANDREWS EAST AT THE PLANTATION

THIS IS A CORRECTIVE INSTRUMENT TO THAT AMENDMENT RECORDED IN THE OFFICIAL RECORDS AS INSTRUMENT NO. 2007043469, PUBLIC RECORDS OF SARASOTA COUNTY, FLORIDA TO REFLECT THE CORRECT DEVELOPER OF KENSINGTON PRESERVE OF ST. ANDREWS EAST AT THE PLANTATION

PURSUANT to Section 718.403, Florida Statutes, and the provisions of the Declaration of Condominium of Kensington Preserve of St. Andrews East at the Plantation as recorded in the Official Records at Instrument #2005244388, as amended, Public Records of Sarasota County, Florida, SAP PANTHER DEVELOPMENT, INC., a Florida corporation, as Developer of Kensington Preserve of St. Andrews East at the Plantation, hereby amends the survey and plot plan attached as Exhibit "A" to said Declaration of Condominium and recorded in Condominium Book 38, Page 23, of the Public Records of Sarasota County, Florida, in accordance with the Certificate of Surveyor attached hereto and by this reference made a part hereof.

194 day of Jehrnay, 200	oper has caused this Amendment to be executed in its name this 2
Witnesses:	
	SAP PANTHER DEVELOPMENT, INC.,
Delawscorrelly	a Florida corporation
Signature of Witness, Debbut Gnrelly	By:
Print Name of Witness	STEPHEN E. LATTMANN,
<u> </u>	As its: President
Signature of Witness Brady	
Print Name of Witness /	
STATE OF ELORIDA	

STATE OF FLORIDA COUNTY OF SARASOTA

The foregoing instrument was acknowledged before me this 19^{12} day of Alluman, as President of SAP PANTHER DEVELOPMENT, INC., a Florida corporation, on behalf of the corporation. The above-named person is personally known to me.

(Seal)



Dealusta	arelly
Notary Public	0

Print or type name of Notary Public

I am a Notary Pubic of the State of Florida and my commission expires on

CERTIFICATE OF SURVEYOR

I, the undersigned Registered Land Surveyor, hereby certify the following:

Date: 3/9/07

- This certificate is made with respect to Building 1734, being Units 101, 102, 201 and 1. 202 of Phase 5. Kensington Preserve of St. Andrews East; at the Plantation, a condominium shown on the Condominium plat recorded in Condominium Book 38, Pages 23 –23E, Public Records of Sarasota County, Florida.
- 2. The Construction of the improvements for said Units are substantially complete.
- The plat, together with the provisions of the Declaration describing the Condominium 3. Property, is an accurate representation of the location and dimensions of said Unit.
- The identification, location and dimensions of the common elements and of each such 4. Unit can be determined from the plat and the provisions of said Declaration.
- 5. All planned improvements, including, but not limited to, landscaping, utility services and access to said Units, and common element facilities, serving the building in which said Unit is located have been substantially completed.

JRI ENGINEERING, INC.

LICENSED SURVEYOR BUSINESS NO. 6673

Ronald Kerfoot

Flörida Surveyor Certificate No. 2994

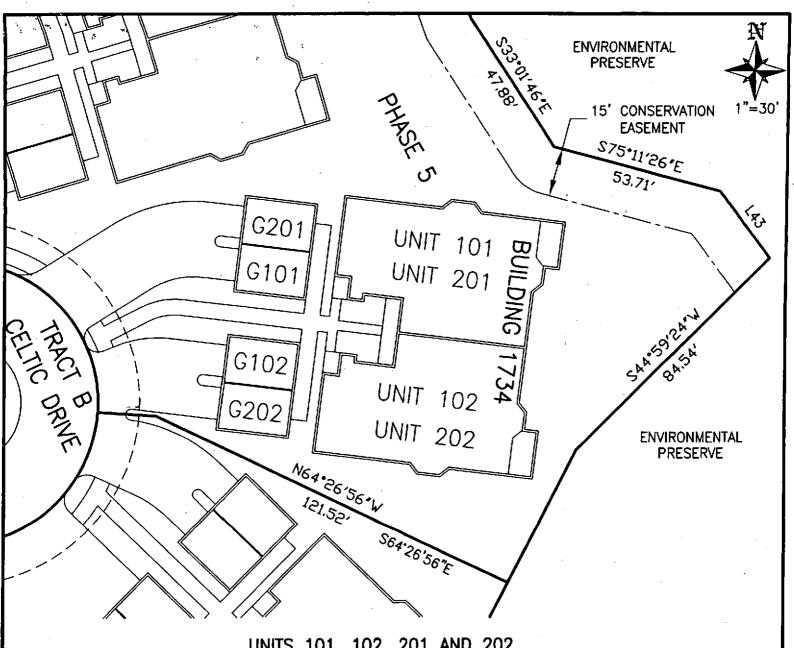
JRI ENGINEERING, INC.

2328 Hancock Bridge Parkway, Suite 114

Cape Coral, Florida 33990

Phone: 239-458-5544

SHEET 1 OF



UNITS 101, 102, 201 AND 202 BUILDING 1734, PHASE 5, "RECORD" FLOOR PLAN KENSINGTON PRESERVE OF ST. ANDREWS EAST AT THE PLANTATION A CONDOMINIUM SARASOTA COUNTY, FLORIDA

LEGEND

Δ C

CB

LIMITED COMMON ELEMENT L.C.E.

G COORD **GARAGE** COORDINATE

RADIUS

ARC LENGTH CENTRAL ANGLE

CHORD LENGTH

CHORD BEARING R/W RIGHT OF WAY

JRI Engineering, Inc.

Planning Engineering Surveying Aerial Photography & Photogrammetry Services

2328 Hancock Bridge Parkway, Suite. 114, Cape Coral, Florida 33990 Phone: 239.458.5544 Fax: 239.458.2233 www.jriengineeringinc.com Surveying Business Certificate of Authorization No. 6673 JRI ENGINEERING, INC.

LICENSED SURVEYOR BUSINESS NO. 6673

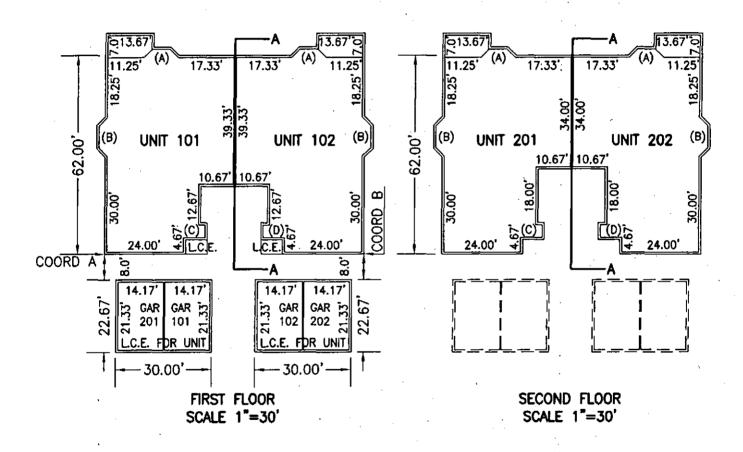
RONALD KERFOOTS

FLORIDA REGISTERED LAND SURVEYOR NO. 2994

SHEET 2 OF 4

	COORD A.		COORD B	
NO	RTH	EAST	NORTH	EAST
174	59.23	13396.48	17389.09	13386.82

NOTE: ALL UNIT DIMENSIONS SHOWN REFER TO INSIDE DIMENSIONS OF THE UNIT AND ARE SUBJECT TO SLIGHT VARIANCE WHICH MAY OCCUR DURING CONSTRUCTION.



UNITS 101, 102, 201 AND 202

BUILDING 1734, PHASE 5, "RECORD" FLOOR PLAN

KENSINGTON PRESERVE OF ST. ANDREWS EAST AT THE PLANTATION

A CONDOMINIUM

SARASOTA COUNTY, FLORIDA

LEGEND

L.C.E. LIMITED COMMON ELEMENT GAR GARAGE

COORD COORDINATE

JRI Engineering, Inc.

Planning Engineering Surveying Aerial Photography & Photogrammetry Services

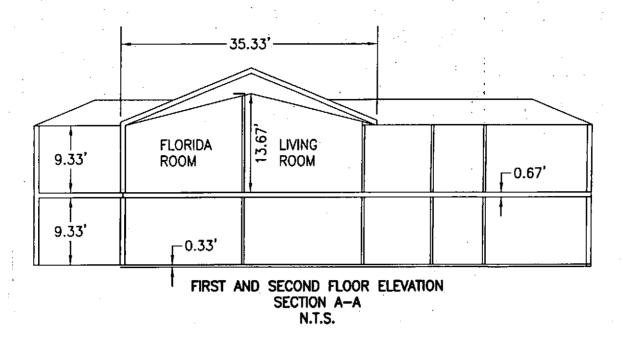
2328 Hancock Bridge Parkway, Suite. 114, Cape Coral, Florida 33990 Phone: 239.458.5544 Fax: 239.458.2233 www.jrienglneeringinc.com Surveying Business Certificate of Authorization No. 6673 JRI ENGINEERING, INC. LICENSED SURVEYOR BUSINESS NO. 6673

1/4/1/3/9/07

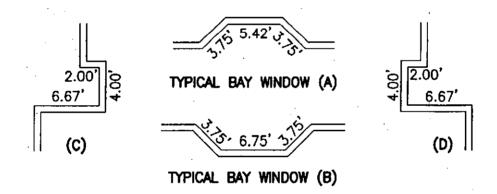
RONADD, KERFOOT

FLORIDA REGISTERED L'AND SURVEYOR NO. 2994

SHEET 3 OF 4



TYPICAL ELEVATIONS



UNITS 101, 102, 201 AND 202

BUILDING 1734, PHASE 5, "RECORD" FLOOR PLAN

KENSINGTON PRESERVE OF ST. ANDREWS EAST AT THE PLANTATION

A CONDOMINIUM

SARASOTA COUNTY, FLORIDA

LEGEND

L.C.E. LIMITED COMMON ELEMENT GAR GARAGE

JRI Engineering, Inc.

Planning Engineering Surveying Aerial Photography & Photogrammetry Services

2328 Hancock Bridge Parkway, Suite. 114, Cape Coral, Florida 33990 Phone: 239.458.5544 Fax: 239.458.2233 www.jriengineeringinc.com Surveying Business Certificate of Authorization No. 6673 JRIŽENGINEERING, INC.

LICENSED SURVEYOR BUSINESS NO. 6673

MIKA 3/9/07

FLORIDA REGISTERED LAND SURVEYOR NO. 2994

SHEET 4 OF 4